PSE on bainbridge island


Transmission Line Routing Community Sounding Board

Meeting 4 CSB Feedback on the Routing Criteria

October 12, 2020



We'll begin at 5pm—all participants will be muted. Technical difficulties? Please call or text Faiza Hassan,



Welcome

Community Sounding Board Members



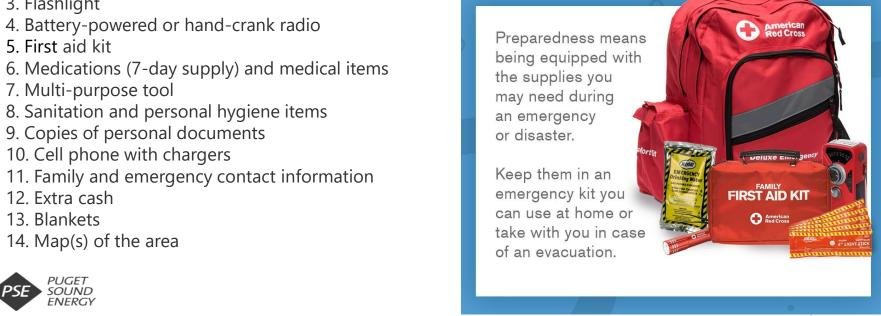
Safety Moment: Emergency Preparedness Kit

Do you have a

KIT?

Building a Safety Kit

- 1. Water: one gallon per person, per day
- 2. Food: non-perishable, easy-to-prepare items
- 3. Flashlight





Zoom Participant Review

- Raise your hand to speak--please remain on mute
- Automatically assigned to a breakout room
- Automatically moved in and out of breakout room



For today



Faiza Hassan is our meeting host.

Please text/call Faiza if you have technical difficulties:

- Attendees are in listen-only mode via YouTube
- Public comments may be emailed to <u>info@psebainbridge.com</u> or left via voicemail at 1-888-878-8632
- CSB members:
 - Listen to and appreciate the diversity of views and opinions.
 - Actively participate in the group.
 - Behave constructively and courteously towards all participants.
 - Respect the role of the facilitator to guide the group process.

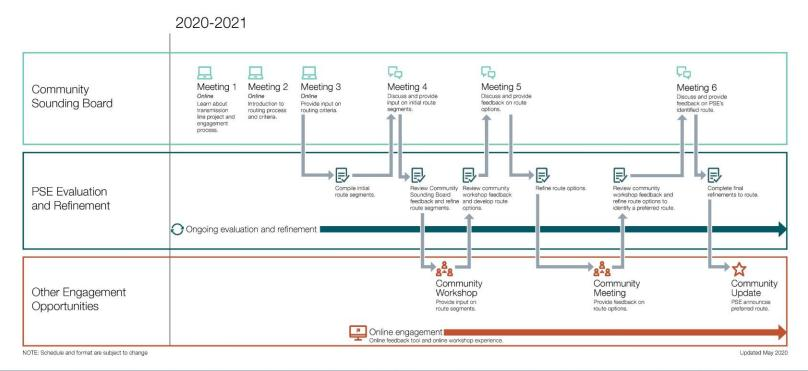
Meeting Agenda



Time	Item	Presenter(s)
5:00 p.m.	Opening	Kierra Phifer, PSE
	Welcome and safety moment Zoom orientation Agenda overview Meeting conduct CSB member introductions	Susan Hayman, Facilitator
5:20 p.m.	Presentation: Study area and Route Segments	Andy Swayne, PSE Kirk Moughamer, HDR
5:40 p.m.	Small group discussion	Breakout group facilitators
6:30 p.m.	Break	
6:35 p.m.	Report-out by small groups	Susan Hayman, Facilitator
7:20 p.m.	Wrap up, next steps	Susan Hayman, Facilitator
7:30 p.m.	Adjourn	

PSE on bainbridge island

Transmission Line Routing Community Engagement Process





Study area and Route Segments Overview

Andy Swayne, PSE Kirk Moughammer, HDR

FINDING BALANCE DURING THE ROUTING PROCESS



STUDY AREA



KEY TERMS

ROUTE SEGMENT

A discrete section of a potential future transmission line. Route Segments will follow existing road rights-of-way and generally travel in the direction of the designated terminal points.

ROUTE OPTION

A pathway between two identified terminal points that links together Route Segments.

CRITERIA

A set of factors by which Route Segments and Route Options will be assessed and compared.



ANALYSIS

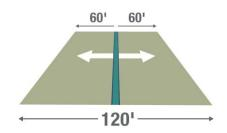
Evaluation was done with GIS using publicly available data

primarily sourced from the City of Bainbridge Island and Kitsap County



The analysis considered a 120-foot wide area measured 60 feet on either side of the line Segment

The analysis area provides a representation of criteria present for initial screening purposes, but is not an estimate of potential impacts.



The output of the analysis are metrics

metrics come in a few typical forms such as:



e.g. land





% **DISTRIBUTION**OF SEGMENT
e.g. land use



#

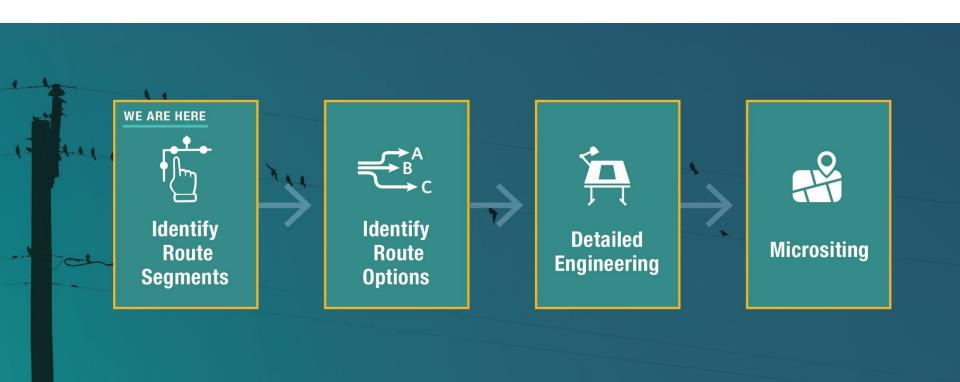
e.g. mapped wetlands

We are still in the preliminary stages of analysis.

This information does not reflect impacts associated with the project.

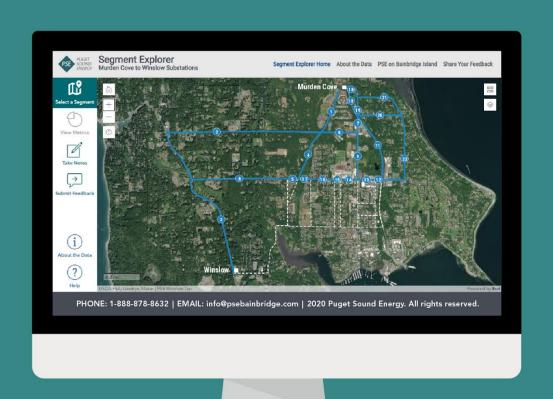
METRICS

CRITERIA ARE MEASURED WITH METRICS.
METRICS CHANGE AS THE PROJECT DEVELOPS.



SEGMENT EXPLORER

Now let's take a look at the comment mapping tool...



Breakout Groups Underway



Observers may email public comments to: info@psebainbridge.com or leave a voicemail at 1-888-878-8632

We will reconvene in the main meeting room at 6:35p.m. for breakout group reports.

See you in a few minutes!



Report-out by breakout groups

Brief recap of discussion themes

Next steps



- Virtual community workshop November 2020
- CSB Meeting #5: Early 2021 (date TBD)
- Remember: Past meeting materials and resources are available at <u>psebainbridge.participate.online</u>



Thank you!